
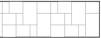

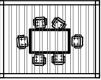


KEY	QNTY	BOTANICAL NAME	COMMON NAME	HT/CAL	SPREAD	ROOT	DROUGHT TOLERANT	NATIVE	REMARKS
DECIDUOUS TREES									
ASA		Acer saccharinum	Silver Maple	70 mm		B.B.B.	High	Yes	Full Form
BPA		Betula papyrifera	Paper Birch	70 mm		B.B.B.	High	Yes	Full Form
CEH		Celtis occidentalis	Hackberry	70 mm		B.B.B.	High	Yes	Full Form
LTP		Liriodendron tulipifera	Tulip Tree	70 mm	cream	B.B.B.	High	Yes	Full Form
QMA		Quercus macrocarpa	Bur Oak	70 mm		B.B.B.	High	Yes	Full Form
TAM		Tilia Americana	Blosswood Linden	70 mm		B.B.B.	High	Yes	Full Form
CONIFERUS TREES									
JVC		Juniperus virginiana	Silver Maple	200 cm		B.B.B.	High	Yes	Full Form
SPECIMEN DECIDUOUS SHRUBS									
ASB		Asteriscaria canadensis "Bulfinch"	Bulfinch Serrisberry	200 cm		B.B.B.	High	Yes	Multi Stem
COA		Cornus canadensis "Multi Stem"	Eastern Red Bud	200 cm	pink/pur	B.B.B.	High	Yes	Multi Stem
CFL		Cornus florida	Flowering Dogwood- dwarf tree form	200 cm	white	B.B.B.	High	Yes	Specimen
DECIDUOUS SHRUBS									
ARM		Aralia nudicaule	Black Chokeberry	60 cm		C.C.	High	Yes	Full Form
CSA		Ceanothus americanus	New Jersey Tea Shrub	60 cm		C.C.	High	Yes	Full Form
CNS		Cornus sericea	Red Osier Dogwood	80 cm		C.C.	High	Yes	Full Form
LDI		Lonicera dioica	Bush Honeysuckle	60 cm		C.C.	High	Yes	Full Form
PTC		Potentilla fruticosa	Native Shrubby Cinquefoil	60 cm		C.C.	High	Yes	Full Form
RNG		Rhus aromatica "Gro-Low"	"Gro-Low" Fragrant Sumac	60 cm		C.C.	High	Yes	Full Form

KEY	QNTY	BOTANICAL NAME	COMMON NAME	HTCAL	SPREAD	ROOT	DROUGHT TOLERANT	NATIVE	REMARKS
CONIFEROUS SHRUBS									
JOS	2	<i>Juniperus communis</i>	Common Juniper		70 cm	C.G.	High	Yes	Full Form
TAC	1	<i>Taxus canadensis</i>	Canadian Yew 'Ground Hemlock'		60 cm	C.G.	High	Yes	Full Form
ORNAMENTAL GRASSES									
ASN	1	<i>Andropogon gerardi</i> 'New Wave'	New Wave Big Bluestem			2 Gal.	High	Yes	Full Form - Native
PAW	1	<i>Panicum virgatum</i>	Switch Grass			2 Gal.	High	Yes	Full Form - Native
SOS	1	<i>Schizanthus scoparium</i>	Little Bluestem			2 Gal.	High	Yes	Full Form - Native
ORNAMENTAL GRASSES									
AUU	1	<i>Arctostaphylos uva-ursi</i>	Bearberry			C.G.#1	High	Yes	Full Form
ACA	1	<i>Anemone canadensis</i>	Canada Anemone			C.G. #1	High	Yes	Full Form
EDH	1	<i>Echinacea purpurea</i>	Purple Cone Flower			C.G.#1	High	Yes	Full Form
RLH	1	<i>Rudbeckia hirta</i>	Native Black Eyed Susan			C.G.#1	High	Yes	Full Form
YES	1	<i>Verbena stricta</i>	Hoary vervain			C.G.#1	High	Yes	Full Form

	Proposed Deciduous Tree		Prop. Unit Paving Type 1
	Proposed Shrubs & Perennials		Prop. Unit Paving Type 2
	Proposed Coniferous Tree		Prop. Unit Paving Type 3
	Proposed Curb/Toe Wall		Proposed Planted Area
	Proposed Raised Planter - Refer to Plan for Height		Prop. Bike Ring
	Proposed Seatwall		Property Line
	Proposed Pergola		Underground Parking
	Proposed Bench		Prop. Ornamental 1.2m ht. Metal Fence
	Prefab Planter		Prop. Privacy Screen by Architect
			Prop. 1.8m ht. Wood Fence
			Prop. 1.5m ht. Chain Link Fence

Panchvati Supermarket

Kewlin Ave

Dundas St E

Camilla Rd

Ullingshott Ln

SITE

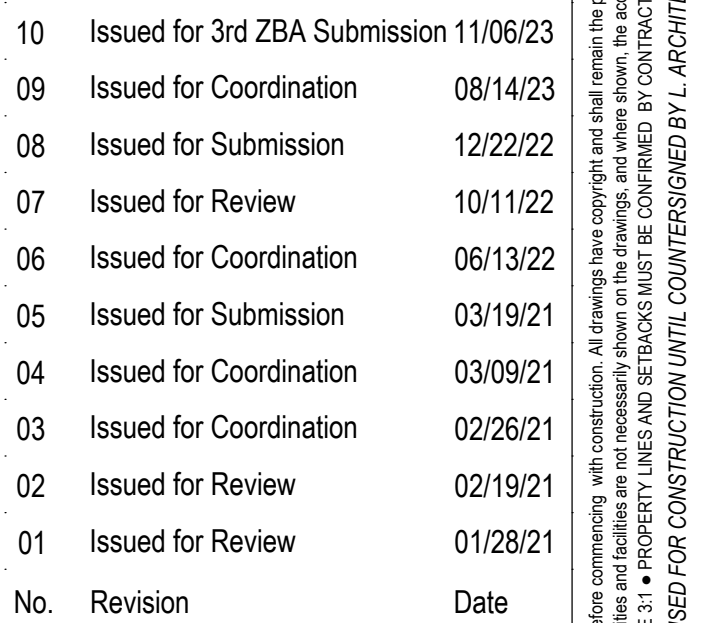
North Arrow

Prop. Concrete
Paving


Prop. Sodded
Area Typ.

Architect:

Notes:



North: Stamp:



Project:

Proposed Residential Development

3016 Kirwin Ave.
Mississauga, Ontario

Scale: **1:200** Date: **Jan. 2021**

Drawn By: **C.F.** Checked By: **L.M.**

Drawing Title:

Landscape Concept Plan

Project No. **21108** Sheet No. **L1-01**

All information contained herein shall remain the property of the Landscape Architect. Copying or any reproduction (part or whole) shall only be permitted with written consent of L.A. Drawings shall include contact information for L.A. A drawing shall not be used for construction unless sealed & SIGNED by the Landscape Architect.

An attempt shall be made to provide preliminary drawings away from buildings or structures at all times. The position of existing above ground and underground utilities and facilities are not guaranteed. Before starting work, the contractor shall locate the exact location of all existing utilities and facilities, and shall assume liability for damages.

NOT FOR ANY AND ALL GRADING INFORMATION REFER TO SITE GRADING ENGINEERING DRAWINGS. NO SLOPES ARE TO EXCEED 3:1 PROPERTY LINES AND SETBACKS MUST BE CONFIRMED BY CONTRACTOR PRIOR TO CONSTRUCTION. ANY AND ALL RETAINING WALLS MUST BE APPROVED BY STRUCTURAL ENGINEER PRIOR TO CONSTRUCTION.

NOTE: SCALE & DIMENSIONS - PRELIMINARY NOT TO BE USED FOR CONSTRUCTION UNLESS COUNTERSIGNED BY ARCHITECT. SIGNED